
URBAN FLOODING: IMPROVEMENT OF PLUVIAL DRAINAGE SYSTEM AGAINST SATURATIONS ON RONDEAU AVENUE IN PARANÁ

Universidad Tecnológica Nacional

Facultad Regional Paraná

Civil Engineering Department, Inglés I

This work is an EFL engineering student project. The pictures and content in this presentation are only used for educational purposes. If there is any copyright conclict, they will be inmediately removed.



Emanuel José Spahn

Nahir Evelyn González

2023

## INTRODUCTION

INTRODUCTION

## General Contextualization

- Urban drainage problems in Paraná during a heavy rain
- Drainage system's poor performance and high runoff flows

Rondeau Avenue, between Fraternidad Street and Raúl L. Uranga Avenue, on a rainy day

## The Purpose of This Presentation

 To address the urban flooding problem on Rondeau Avenue in Paraná

## The Solution

 To improve the poor stormwater drainage system maintenance and to incorporate storm retarders

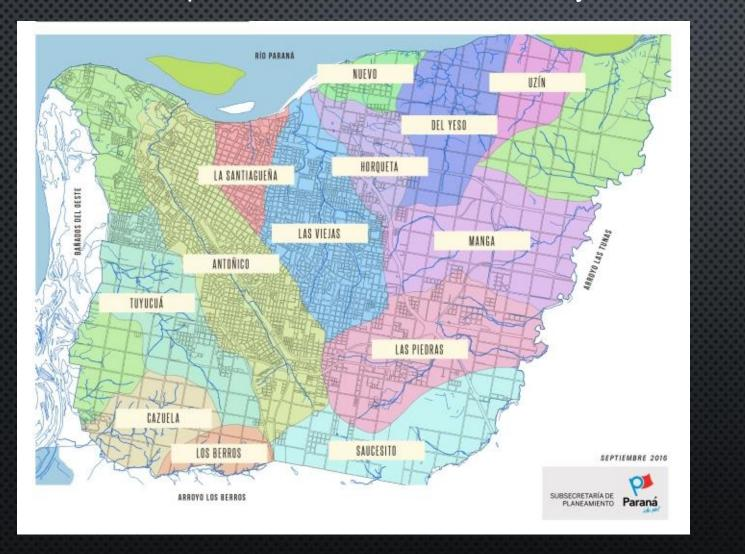
## Map of the Presentation

- Description of the Context
- Problem Statement
- Description of Scenes that Help Picture the Problematic Situation
- Identification and Analysis of the Causes that Give Rise to the Problem
- Indentification and Description of the Consequences
- Problem Approach
- Strengths and Weaknesses of the Proposal

## Work Impact

General vision and understanding of the problem, addressing it through innovate solutions

## Map of the Basins in Paraná City

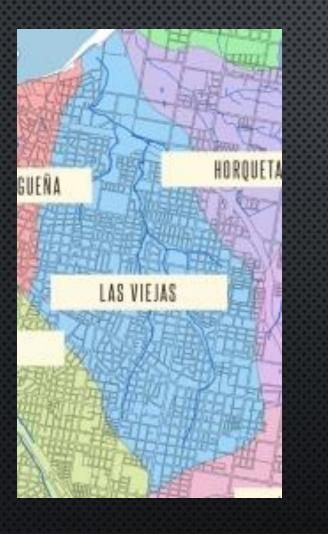


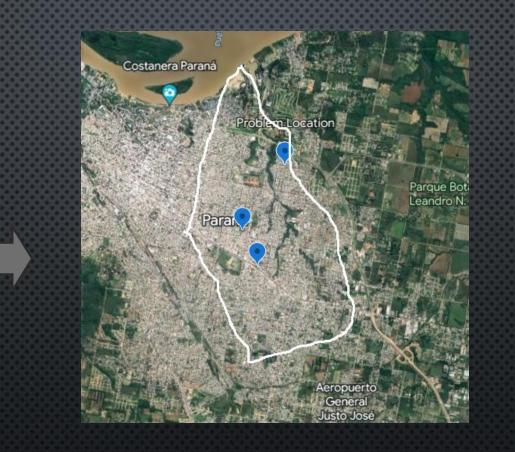
### **General Information**

- 280,087 inhabitants
- 137 square kilometers of surface area

13 basins

## Las Viejas Stream's Basin

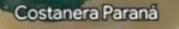




### Characteristics

- Located in the north of the city
- Surface of 12,3 Km2

## Landmarks

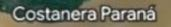


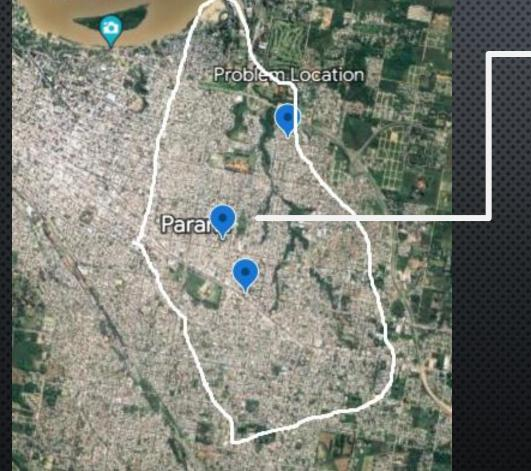




National Technological University, an important engineering university on Almafuerte Avenue

## Landmarks

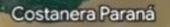


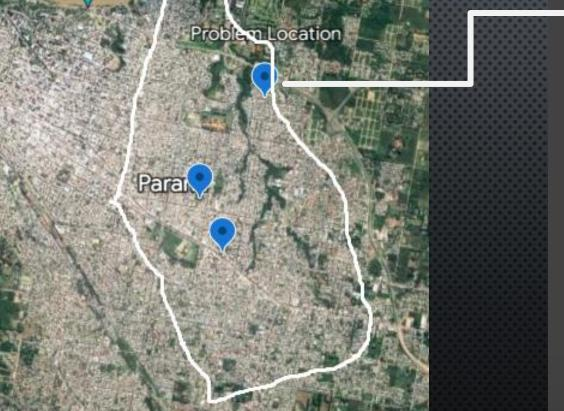




Presbítero Bartolomé Grella Stadium of Atlético Patronato Club

## Landmarks







#### Rondeau Avenue's Analyzed Section

#### Rondeau Avenue's Analyzed Section



### **General Data**


- Next to the Police School of Entre Ríos and the Police Station 14
- Close to the final streach Colorado Stream
- Located between
  Fraternidad St. and
  Uranga Av.
- Paved streets

# PROBLEM DEFINITION AND ANALYSIS PROBLEM STATEMENT

Signature

PROBLEM DEFINITION AND ANALYSIS: PROBLEM STATEMENT

#### Rondeau Avenue's Analyzed Section



### Characteristics

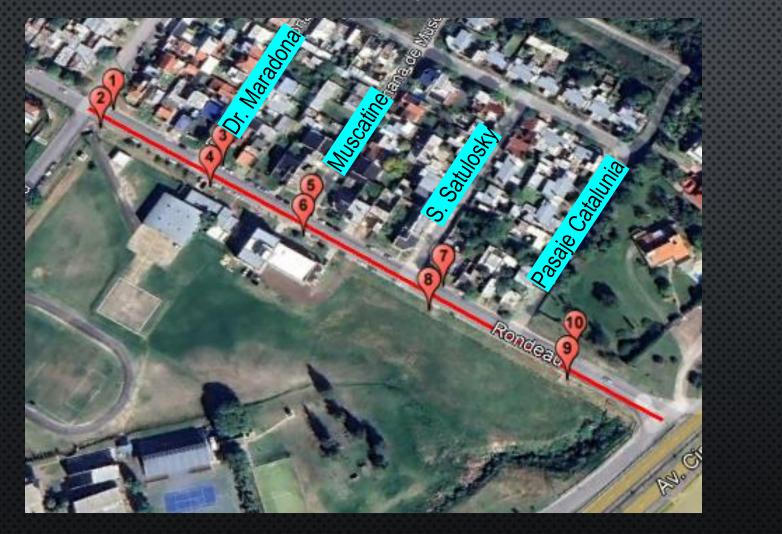
• Length of 340 meters

Unevenness of 7 meters

High longitudinal slope

#### PROBLEM DEFINITION AND ANALYSIS: PROBLEM STATEMENT

#### Rondeau Avenue's Analyzed Section



### Characteristics

- Drainage system integrated by 10 sumps
  - Water runoff from other elevated streets when it rains

# PROBLEM DEFINITION AND ANALYSIS DESCRIPTION OF SCENES THAT HELP PICTURE THE PROBLEMATIC SITUATION

PROBLEM DEFINITION AND ANALYSIS: DESCRIPTION OF SCENES THAT HELP PICTURE THE PROBLEMATIC SITUATION

#### Rondeau Avenue's Flooding



### Characteristics

Thestreetisoverflowed from side toside and also advancesonto the edges of thesidewalk.

PROBLEM DEFINITION AND ANALYSIS: DESCRIPTION OF SCENES THAT HELP PICTURE THE PROBLEMATIC SITUATION


#### Rondeau Avenue's Flooding

### Characteristics

- The water flowing from east to west, following the direction of the North access route
- Drains cannot cope with the volume of this flow.

PROBLEM DEFINITION AND ANALYSIS: DESCRIPTION OF SCENES THAT HELP PICTURE THE PROBLEMATIC SITUATION

#### Rondeau Avenue's Sedimentation



### Characteristics

 A lot of sediments are accumulated on the asphalt after rainfall.

## PROBLEM DEFINITION AND ANALYSIS IDENTIFICATION AND ANALYSIS OF CAUSES OR FACTORS THAT GIVE RISE TO THE PROBLEM

PROBLEM DEFINITION AND ANALYSIS: IDENTIFICATION AND ANALYSIS OF CAUSES OR FACTORS THAT GIVE RISE TO THE PROBLEM

**Obstruction of Storm Drains** 



#### Description

- Inadequate maintenance of the stormwater drainage system
- Progressive sediment accumulation due to rain
- Three out of ten storm drains need for comprehensive unclogging

PROBLEM DEFINITION AND ANALYSIS: IDENTIFICATION AND ANALYSIS OF CAUSES OR FACTORS THAT GIVE RISE TO THE PROBLEM

**Excessive Longitudinal Slope** 



#### Description

- The presence of curb opening inlet type storm drains
- Efficiency of this type of sink for longitudinal slopes less than 3%
- Existence of an area with a longitudinal slope exceeding this percentage

PROBLEM DEFINITION AND ANALYSIS: IDENTIFICATION AND ANALYSIS OF CAUSES OR FACTORS THAT GIVE RISE TO THE PROBLEM

#### **Reduction of Absorbent Surface**



#### Description

- Decreased water runoff due to limited absorbent surface caused by urban expansion
- Recent significant urban growth in the region

# PROBLEM DEFINITION AND ANALYSIS IDENTIFICATION AND DESCRIPTION OF THE CONSEQUENCES

PROBLEM DEFINITION AND ANALYSIS: IDENTIFICATION AND DESCRIPTION OF THE CONSEQUENCES

#### Pavement Breakage and Safety Risks



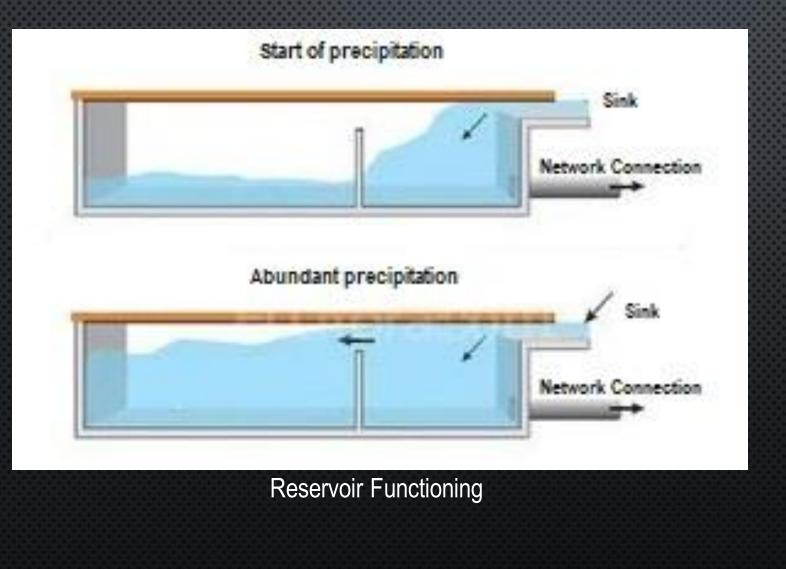
#### Description

- Risk to vehicular and pedestrian safety due to poor pavement grip and visibility
- Gradual pavement cracks and their increase due to traffic from floods
- Skidding risk for vehicles at the junction curve between Rondeau Avenue and Uranga Avenue

# THE WAY FORWARD PROBLEM APPROACH

THE WAY FORWARD: PROBLEM APPROACH

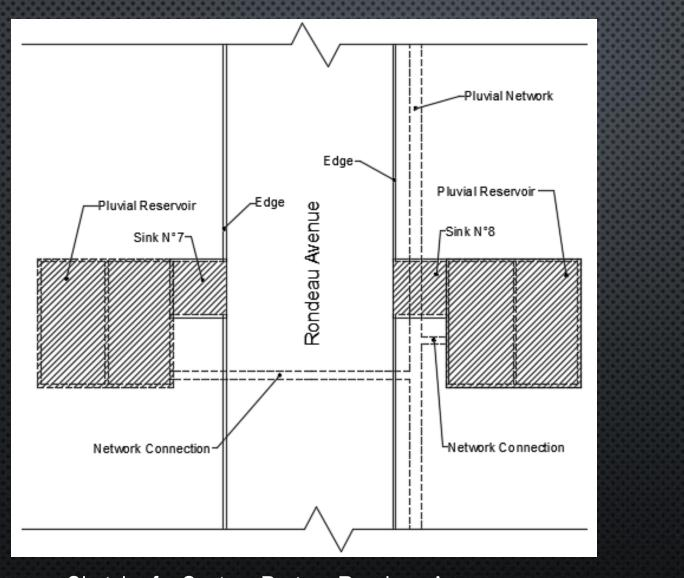
#### A Two-Step Approach is Required to Address the Problem



### First Step

- Pluvial retarders are needed.
- These are connected directly to the storm drains and to the drain network's pipelines.
- They are divided into two compartments.

#### THE WAY FORWARD: PROBLEM APPROACH



#### Sketch of a System Part on Rondeau Avenue

#### **Previous Tasks**

- Excavate the sidewalk area next to each sink hole.
- Relocate underground utility facilities.
- Assemble prefabricated concrete panels to build the reservoirs.

## **Proposal Second Step**

Improve the maintenance service.

## THE WAY FORWARD STRENGTHS AND WEAKNESSES OF THE PROPOSAL

THE WAY FORWARD: STRENGTHS AND WEAKNESSES OF THE PROPOSAL

Advantanges

- It is a low-complexity work.
- It is a lasting solution.

THE WAY FORWARD: STRENGTHS AND WEAKNESSES OF THE PROPOSAL

#### Disadvantanges

Expensive tasks such as:

- Excavating the required volume of land
- Conducting necessary shoring work
- Relocating service lines

# CONCLUSION

## **Final Statement**

- The problem affects a significant percentage of the population
- Due to the lack of maintenance, pavement deterioration and risks to the safety of users are generated.
- The incorporation of the reservoir and the improvement of the maintenance service guarantee feasible and economically reasonable engineering solutions.

## References

[1] URBAN DRAINAGE DESIGN MANUAL, 1ER. ED. FEDERAL HIGHWAY ADMINISTRATION, WASHINGTON DC UNITED STATES, 1996.

[2] ELLITORAL.COM, "RETARDADORES PLUVIALES: QUIEREN QUE EL ESTADO LOS INSTALE EN ESPACIOS PÚBLICOS." ACCESSED: OCT. 10, 2023. [ONLINE]. AVAILABLE: HTTPS://WWW.ELLITORAL.COM/AREA-METROPOLITANA/RETARDADORES-PLUVIALES-QUIEREN-INSTALE-ESPACIOS-PUBLICOS\_0\_S3yrGlLdq0.html


URBAN FLOODING: IMPROVEMENT OF PLUVIAL DRAINAGE SYSTEM AGAINST SATURATIONS ON RONDEAU AVENUE IN PARANÁ

Universidad Tecnológica Nacional

Facultad Regional Paraná

Civil Engineering Department, Inglés I

This work is an EFL engineering student project. The pictures and content in this presentation are only used for educational purposes. If there is any copyright conclict, they will be inmediately removed.



**Emanuel José Spahn** 

Nahir Evelyn González

2023